





SP 03: Modelling soil erosion and related organic carbon transport

Researchers

- Prof. Dr. Jürgen Schmidt
- Dipl.-Geogr. Marcus Schindewolf





Objective

In order to control soil degradation and organic carbon losses in the Southern Amazonia region effectively a Decision-Support-System (DSS) should be developed and implemented. As an integral component of the DSS this part of the project aims to adopt and validate an advanced soil erosion and deposition model EROSION 3D for the southern Amazonia region. Using the model it will be possible to:

- (1) identify the hotspots of soil loss or deposition on regional scale under present and future climate and socio-economic conditions
- (2) estimate the related nutrient and organic carbon losses/yields
- (3) locate the pass over points at which eroded sediments, particle-bound nutrients and particulate organic matter enter surface water bodies

Laboratory Work

IV. Distribution of organic carbon related to textural classes

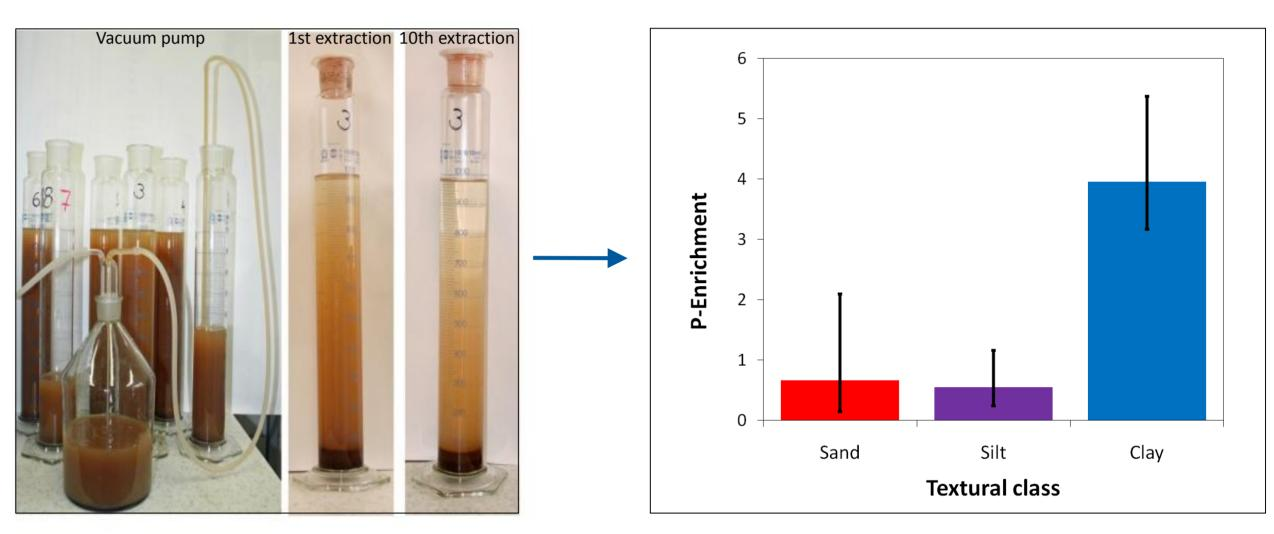
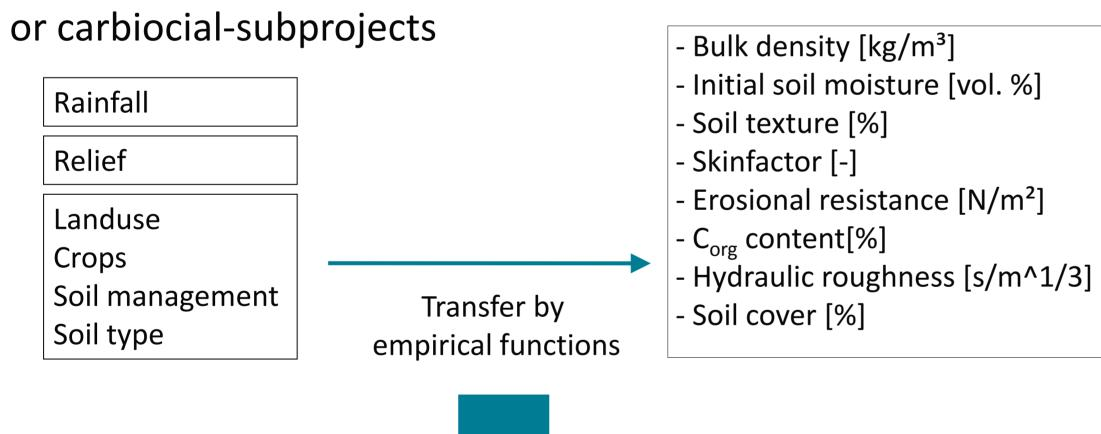


Fig. 4: Laboratory separation of textural classes

Fig. 5: Enrichment of Phosphorous related to textural classes

Parameter Identification

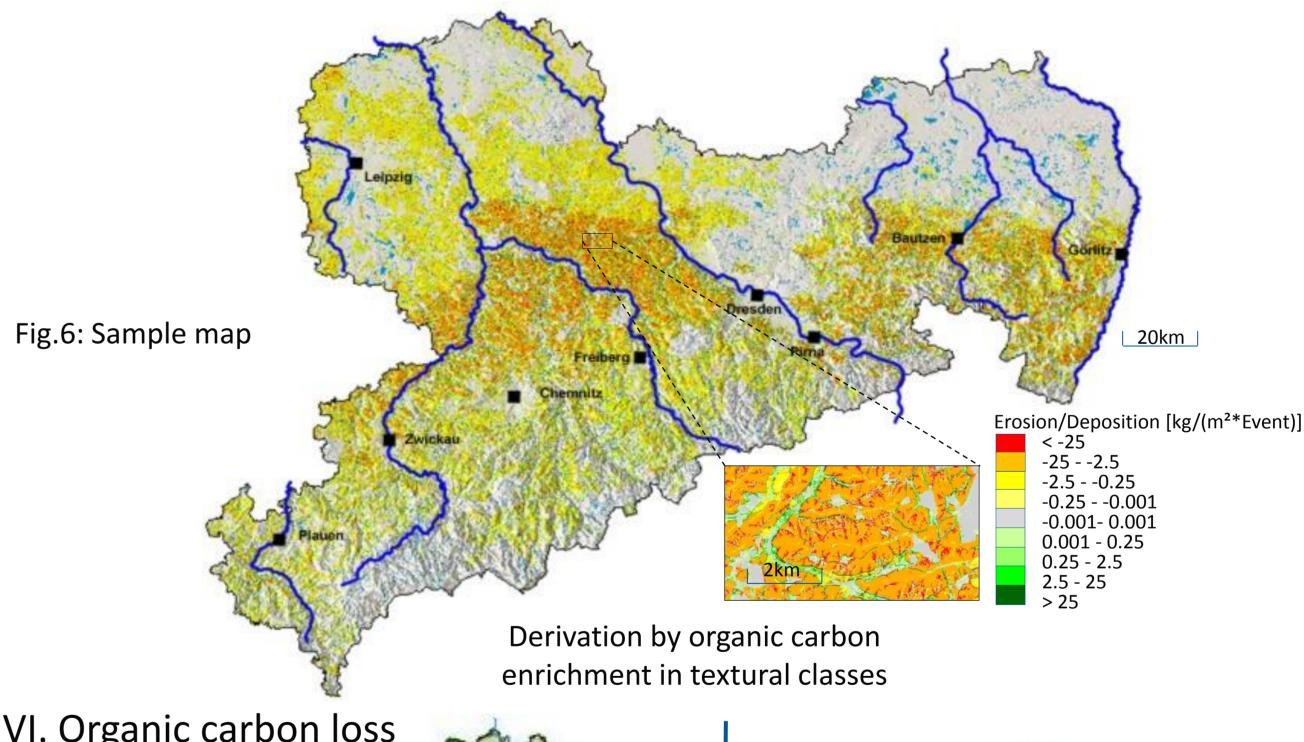
I. General parameters provided by existing databases

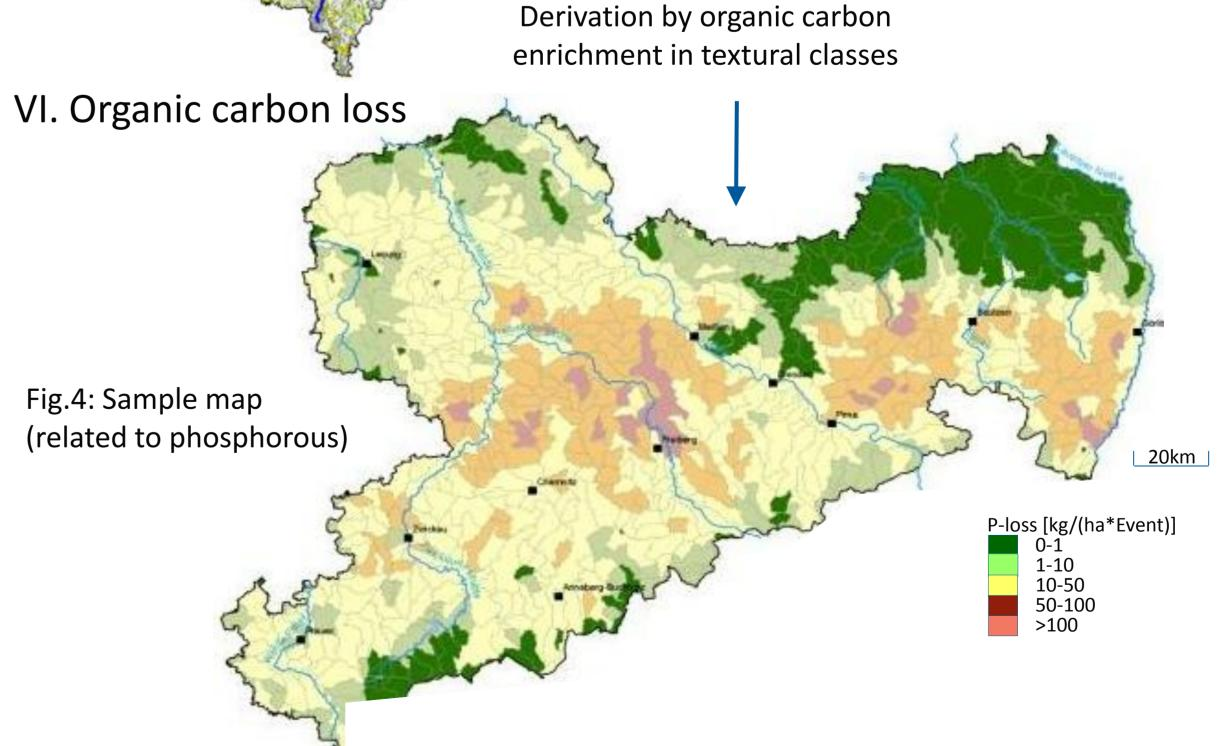


II. Erosion specific parameters

Expected Results

V. Simulated soil loss and deposition





Experiments

III. Empirical functions need to be validated by simulated rainfall experiments

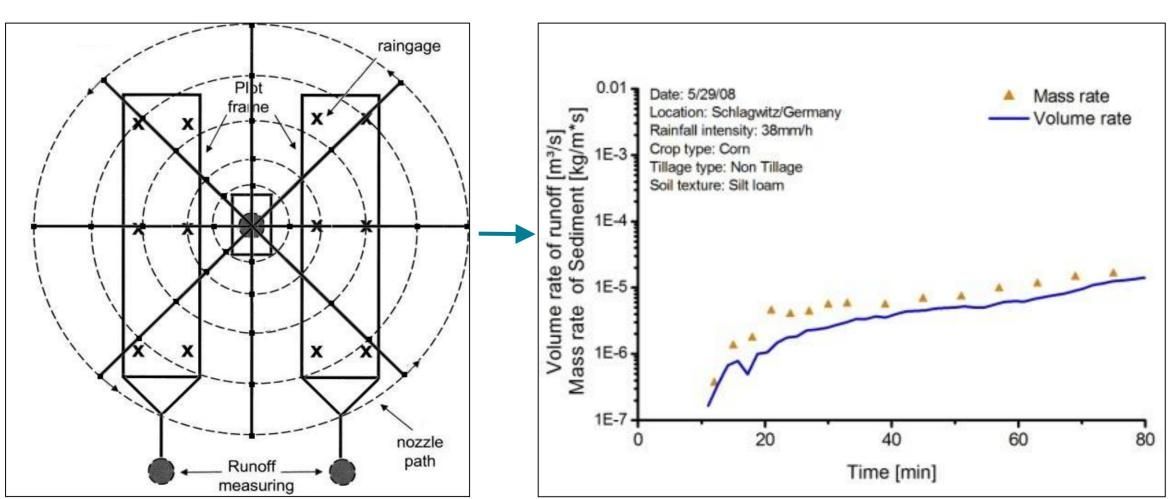


Fig. 1: Rainfall simulator Swanson type Fig. 2: Experimental results





SPONSORED BY THE